

#### Swedish Armed Forces

What are the impacts of space weather and what information do we need?



## Space Weather since 2010

- The Swedish Armed Forces has used space weather <u>forecasts</u> for planning purposes since fall 2010.
- It is mainly used for staffs (as part of the weather information) and communication planning.



## Main impact areas

- HF communication
- Satellite communication

To a lesser extent

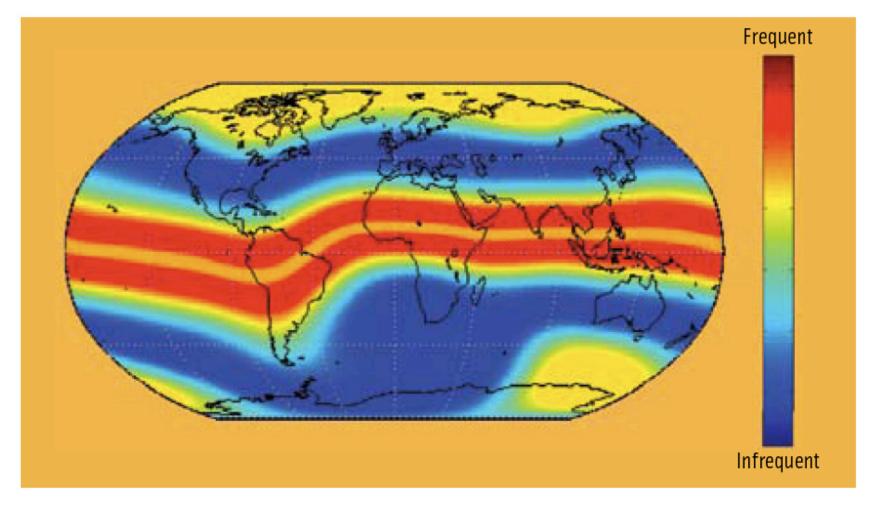
GNSS services



## High frequency radio

- Ground and sea forces uses HF radio as main long distance communication.
- Northern Sweden often has disturbances.
- Mission areas (Greater Horn of Africa and Mali) have disturbances every evening.





"GNSS and Ionospheric Scintillation" by prof Paul Kintner et al from "Inside GNSS" July/August 2009



#### Satellite communication

 The Swedish Armed Forces don't have it's own satellites but buy satellite bandwidth from commercial companies. It is used mainly at camps and larger vessels.



#### GNSS services

 GNSS is mostly used as "cheap", "easy" and "nice to have" with more resilient and expensive systems as primary systems.



#### What do we need?

- For frequency planning the state of the local ionosphere 12-48 hours in advance is wanted.
- For satellite communication a heads up 24-48 hours in advance is wanted.
- For GNSS disturbances the expected duration and degradation/loss is wanted 12-24 hours in advance.



### Todays sources

- 557<sup>th</sup> Weather Wing military tailored space weather forecasts is the core.
- SWPC is used for redundancy.
- 3hr forecast of Kp from RWC Sweden.
- HF forecast (<u>LAMP</u>) for 0-1000 km from Australian Space Weather Services.



#### In the future

 Space Situational Awareness / Recognised Space Picture will be necessary with space weather as an important part.

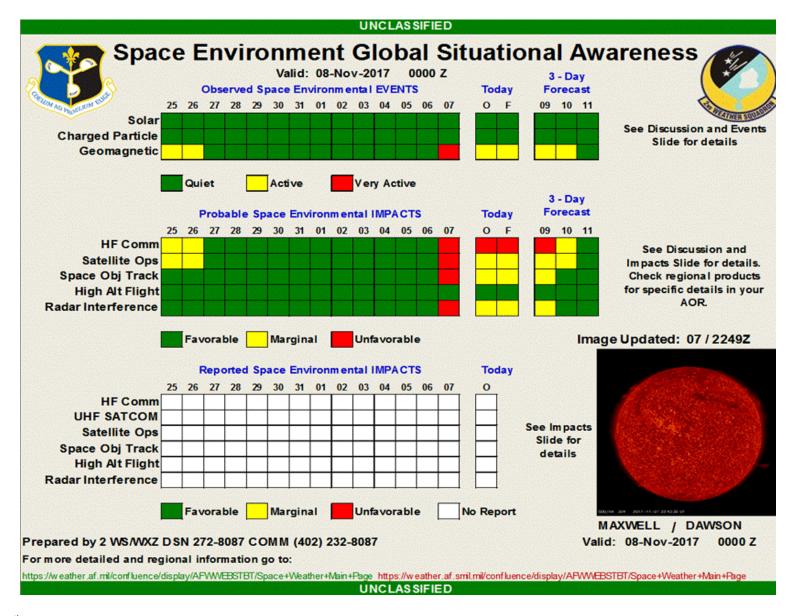


## Questions?




# Thank you!

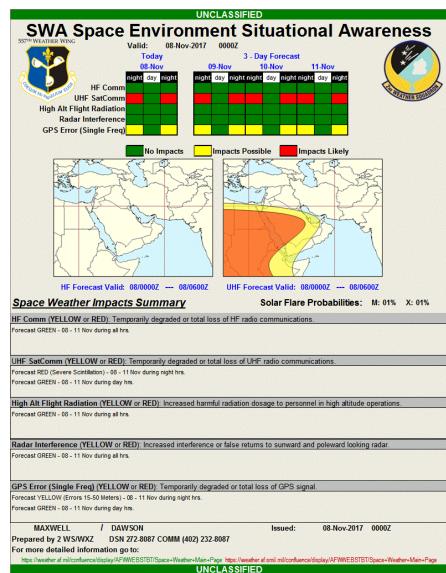




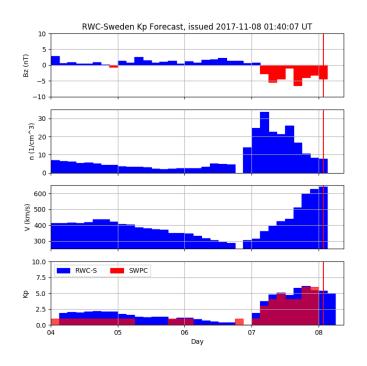
Source: 557th Weather Wing

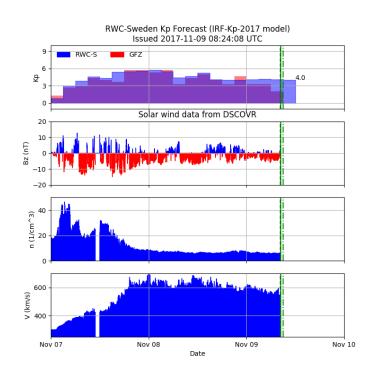






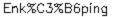
Source: 557th Weather Wing



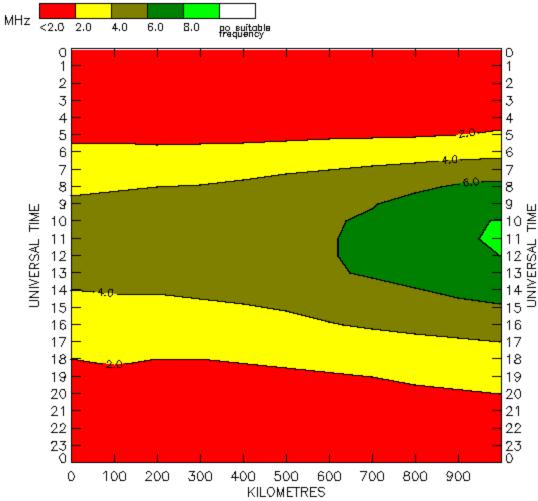


Local Area Mobile Predictions

8 November, 2017



Point to point communication within 1000kms of above location.



Copyright Commonwealth of Australia 2017, Australian Bureau of Meteorology